

# County of Fresno

DEPARTMENT OF PUBLIC WORKS AND PLANNING STEVEN E. WHITE, DIRECTOR

DATE: January 25, 2024

> TO: Department of Public Works and Planning, Attn: Steven E. White, Director

Department of Public Works and Planning, Attn: Bernard Jimenez,

Planning and Resource Management Officer

Development Services and Capital Projects, Attn: William M. Kettler,

**Deputy Director** 

Development Services and Capital Projects, Attn: Chris Motta, Division Manager

Development Services and Capital Projects, Attn: Tawanda Mtunga,

Principal Planner

Development Services and Capital Projects, Current/Environmental Planning, Attn: David Randall, Senior Planner

Development Services and Capital Projects, Policy Planning, Attn:

Mohammad Khorsand, Senior Planner

Development Services and Capital Projects, Zoning & Permit Review,

Attn: James Anders, Senior Planner/Daniel Gutierrez, Senior

Development Services and Capital Projects, Development Engineering,

Attn: Laurie Kennedy, Office Assistant III

Water and Natural Resources Division, Attn: Augustine Ramirez, Division Manager

Water and Natural Resources Division, Attn: Roy Jimenez, Senior Planner

Water and Natural Resources Division, Transportation Planning, Attn:

Hector Luna, Senior Planner/Darren Findley, Senior Engineering Technician/Brody Hines, Planner

Water and Natural Resources Division, Community Development, Attn:

Yvette Quiroga, Principal Planner

Design Division, Attn: Mohammad Alimi, Division Manager;

Erin Haagenson, Principal Staff Analyst

Resources Division, Attn: Daniel Amann, Interim Division Manger

Resources Division, Special Districts, Attn: Christopher Bump, Principal Staff Analyst,

Road Maintenance and Operations Division, Attn: Wendy Nakagawa,

Supervising Engineer

Department of Public Health, Environmental Health Division, Attn: Deep

Sidhu, Supervising Environmental Health Specialist; Kevin Tsuda, Environmental Health Specialist;

Agricultural Commissioner, Attn: Melissa Cregan

Sheriff's Office, Attn: Captain Ryan Hushaw, Adam Esmay, Kevin Lolkus, Lt. Brandon

CA Highway Patrol (CHP), Attn: Captain Kevin Clays,

Pacific Gas and Electric, Centralized Review Team, Attn: PGEPlanReview@pge.com

Table Mountain Rancheria, Attn: Robert Pennell, Cultural Resources Director

Fresno County Fire District, Attn: Diane Rodriguez

California Department of Forestry & Fire Protection, Attn:

FKU.Prevention-Planning@fire.ca.gov

Sierra Resource Conservation District, Attn: Kelly Kucharski, District Manager

Sierra Foothill Conservancy, Attn: Chuck Peck, Executive Director

California Department of Parks and Recreation Millerton Lake State Recreation

Area, Attn: Kent Gresham, Superintendent

FROM: Reymundo Peraza, Planner

**Development Services and Capital Projects Division** 

SUBJECT: Director's Review and Approval No. 4748

APPLICANT: Monica Renna

DUE DATE: 15 DAYS AFTER

The Department of Public Works and Planning, Development Services and Capital Projects Division is reviewing the subject application proposing to allow for the permitting of a mobile homes as a second dwelling unit The subject property is a 5-acre parcel located within the AE-40 (Exclusive Agricultural, 40-acre minimum parcel size) Zone District.

The subject parcel is located on the west side of Wellbarn Road, approximately 11-miles from the City of Clovis. (APN: 118-191-04) (ADDRESS: 26005 Wellbarn Road) (Sup. Dist. 5).

Based upon this review, a determination will be made regarding conditions to be imposed on the project, including necessary on-site and off-site improvements.

We must have your comments by **February 9, 2024**. Any comments received after this date may not be used.

If you do not have comments, please provide a "NO COMMENT" response to our office by the above deadline (e-mail is also acceptable; see email address below).

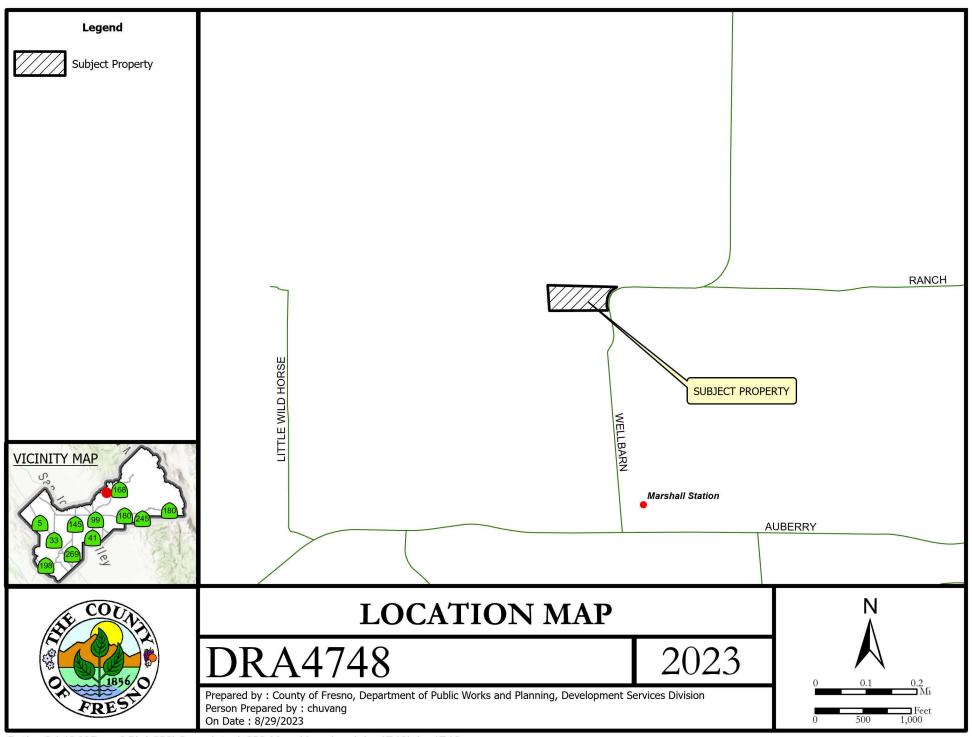
Please address any correspondence or questions related to environmental and/or policy/design issues to me, Reymundo Peraza, Planner, Development Services and Capital Projects Division, Fresno County Department of Public Works and Planning, 2220 Tulare Street, Sixth Floor, Fresno, CA 93721, or call (559) 600-4224, or email rperaza@fresnocountyca.gov

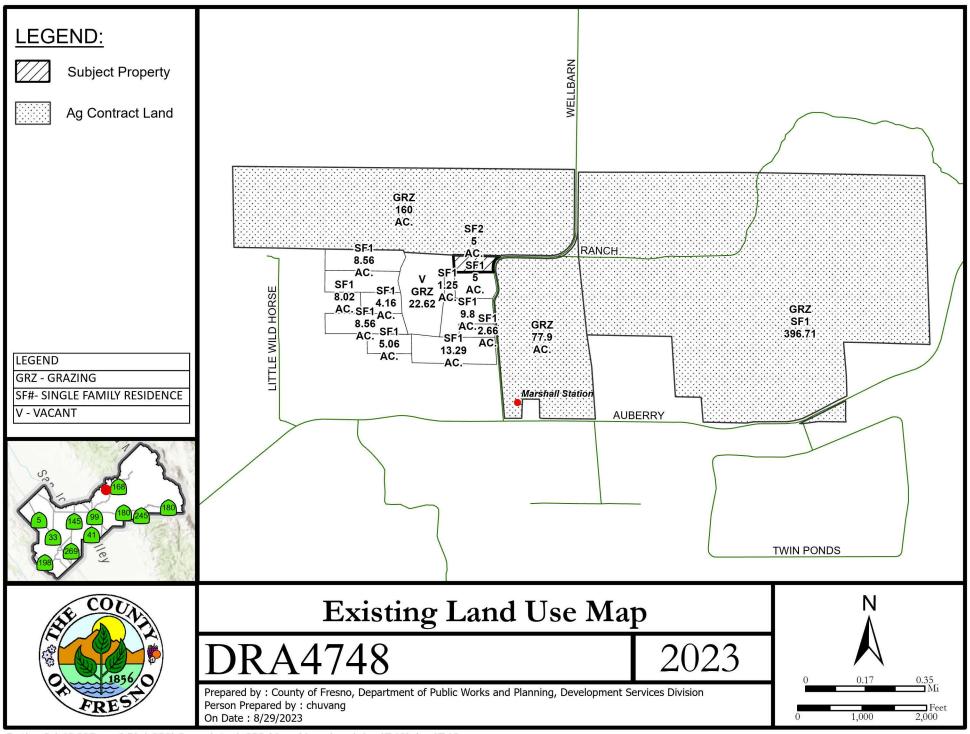
RP

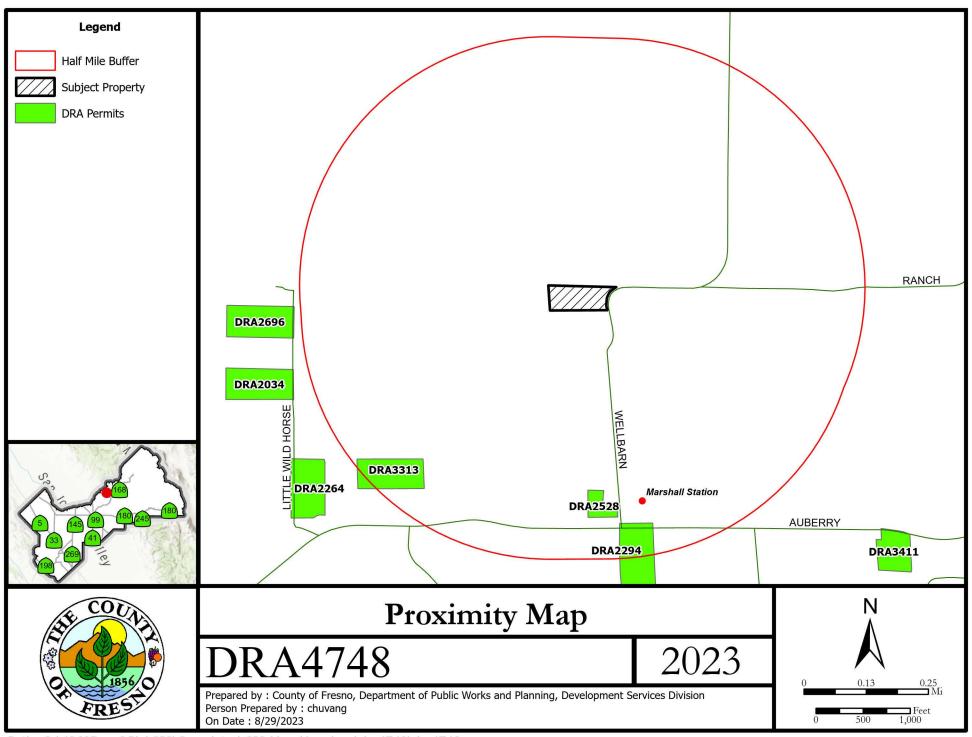
G:\4360Devs&PIn\PROJSEC\PROJDOCS\DRA\4700-4799\4748\Routing\DRA 4748 Routing Ltr.doc

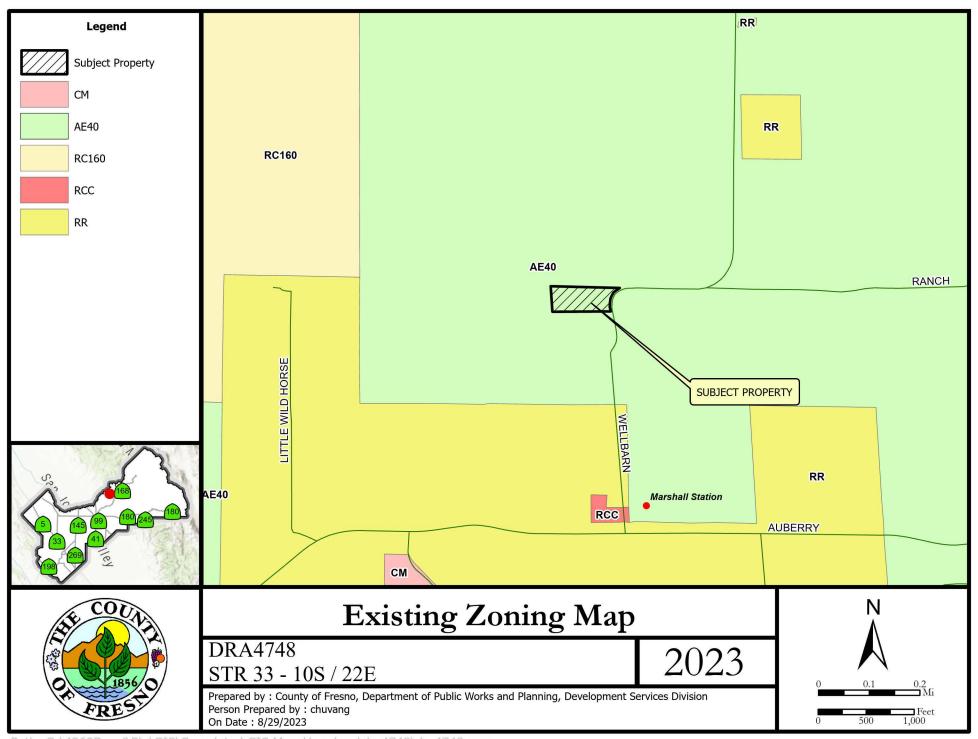
Activity Code (Internal Review): 2392

**Enclosures** 









# COUNTY ISSO CONTRACTOR OF THE STATE OF THE S

Fresno County Department of Public Works and Planning

Date Received: 12-19-23

DRA 4748

/Appliention No

#### **MAILING ADDRESS:**

Department of Public Works and Planning Development Services Division 2220 Tulare St., 6<sup>th</sup> Floor Fresno, Ca. 93721 LOCATION:

Southwest corner of Tulare & "M" Streets, Suite A

Street Level

Fresno Phone: (559) 600-4497

Toll Free:

1-800-742-1011 Ext. 0-4497

| 1165110, Cd. 33721   | 1-800-742-1011 Ext. 0-4437   |
|--|--|
| APPLICATION FOR:   | DESCRIPTION OF PROPOSED USE OR REQUEST:  |
| □ Pre-Application (Type) Second Residence  | Parmics in P   |
| Amendment Application Director Review and Approval   | Permission for a<br>Second residence   |
| ☐ Amendment to Text ☐ for 2 <sup>nd</sup> Residence  | See and pared  |
| ☐ Conditional Use Permit ☐ Determination of Merger   | second residence   |
| ☐ Variance (Class )/Minor Variance ☐ Agreements  |  |
| ☐ Site Plan Review/Occupancy Permit ☐ ALCC/RLCC  | *  |
| ☐ No Shoot/Dog Leash Law Boundary ☐ Other  |  |
| General Plan Amendment/Specific Plan/SP Amendment)   |  |
| Time Extension for   |  |
| CEQA DOCUMENTATION:   Initial Study   PER   N/A  |  |
| PLEASE USE FILL-IN FORM OR PRINT IN BLACK INK. Answer all questions comple   |  |
| and deeds as specified on the Pre-Application Review. Attach Copy of Deed, inc   | cluding Legal Description.   |
| LOCATION OF PROPERTY: West side of Wellbarn Rd.  |  |
| between and  |  |
| Street address: 26005 Wellbarn   | Rd.  |
| APN: 118-191-04 Parcel size: 5-acres   | Section(s)-Twp/Rg: S 33 - T 10 S/R 22 E  |
| ADDITIONAL APN(s):   |  |
| I, Monico Remma (signature), declare that I am the own the above described property and that the application and attached documents knowledge. The foregoing declaration is made under penalty of perjury.  Owner Print or Type)  Applicant (Print or Type)  Applicant (Print or Type)  Address  City  | wner, or authorized representative of the owner, of are in all respects true and correct to the best of my    Clouis 936/9 559-855-846   Zip Phone   P |
|  |  |
| Representative (Print or Type) Address City  | Zip Phone  |
| CONTACT EMAIL: Monica-renna @ Mail. Con  | 4  |
| OFFICE USE ONLY (PRINT FORM ON GREEN PAPER)  | UTILITIES AVAILABLE:   |
| Application Type / No.: Fee: \$  | WATER: Yes 🗓 / No  |
| Application Type / No.: Fee: \$  |  |
| Application Type / No.: Fee: \$ Application Type / No.: Fee: \$  | Agency: Well   |
| PER/Initial Study No.: Fee: \$   | SEWER: Yes 🔀 / No  |
| Ag Department Review: Fee: \$  | The second of th |
| Health Department Review: Fee: \$  | Agency: >eptic   |
| Received By: P. Invoice No.: 287084 TOTAL: \$ 1789.00  | 2  |
| STAFF DETERMINATION: This permit is sought under Ordinance Section:  | Sect-Twp/Rg: T S /R E  |
| C Secretary Company Co | APN#   |
| Related Application(s):  | APN #  |
| Zone District:   | APN #  |
| Zone District.   | ADNI 4   |

Parcel Size:

93083005 RECORDING REQUESTED BY: James J. Marshall and Mary G. Marshall WHEN RECORDED, MAIL TO: RECORDED IN OFFICIAL RECORDS OF FRESNO COUNTY, CALIFORNIA NAME: James J. Marshall and Mary G. Marshall ADDRESS: 26005 Welbarn Rd. JUN 2 - 1993 CITY / STATE: Clovis, CA 93611 **Ouitclaim Deed** FEE WILLIAM C. GREENWOOD Without consideration, I (We) James J. Marshall and Mary G. Marshall County Recorder (Full Names of Property Owners) Husband and Wife SPACE ABOVE FOR RECORDER'S USE grant to the intervivos trust. The Marshall Family Revocable Living Trust (Name of the Revocable Living Trust) and the initial trustee(s) <u>James Jacob Marshall and Mary Grace Marshall</u>
(Full Names of the Initial Trustees) Fresno all that real property located in the City of\_ and/or County of State of <u>California</u> the full legal description of which is: The North  $\frac{1}{2}$  of the Northeast  $\frac{1}{4}$  of the Southwest  $\frac{1}{4}$  of the Northeast  $\frac{1}{4}$  of Section 33, Township 10 South, Range 22 East, M.D.B. & M., according to the United State Government Township Plats. STATEMENT OF NO TAX DUE: The transfer here is between the grantor and the grantor's Revocable Living Trust for the benefit of the grantor and the grantor's spouse. LINDA ACEVEDO COMM. #969104 Notary Public-California FRESNO COUNTY My comm. expires JUL 05,1996 NO TRANSFER TAX APPLIES 'ax Assessor's Parcel No: 118-191-04 at City/County of TYESKO his Quitclaim Deed is executed on the (Signature of Owner) (Signature of Owner) Notary Public neono (Seal) before me, I. Marshall & Mary G. Marshall personally known to me (or oved to me on the basis of satisfactory evidence) to be the person(s) whose name(s) is are subscribed the within instrument and acknowledged to me that he/she/they executed the same in his/her/their thorized capacity(ies), and that by his/her/their signature(s) on the instrument the person(s), or the tity upon behalf of which the person(s) acted, executed the instrument. Kenda Acoesedo

Signature

ITNESS my hand and official seal.



# County of Fresno

DEPARTMENT OF PUBLIC WORKS AND PLANNING STEVEN E. WHITE, DIRECTOR

#### AGENT AUTHORIZATION

#### **AUTHORIZATION OF AGENT TO ACT ON BEHALF OF PROPERTY OWNER**

The Agent Authorization form is required whenever a property owner grants authority to an individual to submit and/or pursue a land use entitlement application on their behalf. This form must be completed by the property owner and submitted with the land use entitlement application to confirm that the property owner has granted authority to a representative to sign application forms on their behalf and represent them in matters related to a land use entitlement application.

The below named person is hereby authorized to act on my behalf as agent in matters related to land use entitlement applications associated with the property listed below.

| iana use entitiement applications associated with th  | o property nated below.  |
|---|--|
| Monica Renna<br>Agent Name (Print or Type)  P.O. Box 518  Mailing Address   | Company Name (Print or Type)  Prather, CA 9365/ City / State / Zip Code                  |
| 559-907-4024<br>Phone Number  | Monica renna mail.com Email Address  |
| 118 - 19.1 - 04<br>Project APN  | 26005 Wellbarn Rd Project Street Address   |
| ☐ A list consisting of additional properties is attack  | ched (include the APN for each property).  |
| Project Description (Print or Type):  |  |
| The undersigned declares under penalty of perjury to property referenced in this authorization and that the act on behalf of all the owners of said property. The authority to the designated agent and retains full resmakes on behalf of the owner. | ey have the authority to designate an agent to<br>undersigned acknowledges delegation of |
| Mary Grace Mar3 hall  Sowner Name (Print or Type)  Phone Number   | Date -8462<br>-855-8462<br>Semail Address One+ ptc. net                                  |

\* If the legal owner of the property is a corporation, company, partnership or LLC, provide a copy of a legal document with this authorization form showing that the individual signing this authorization form is a duly authorized partner, officer or owner of said corporation, company, partnership or LLC.

G:\4360Devs&PIn\FORMS\F410 Agent Authorization 8-14-19.doc

#### Email To: monica.renna@mail.com

# COUNTY TO THE STORY OF THE STOR

Rev 12/21/22

G:\4360Devs&PIn\FORMS\F226 Pre-Application Review.docx

# **Development Services** and

# Pre-Application Review Department of Public Works and Planning

Capital Projects
Division

Mail To:
26005 W

Mail To: 26005 Wellbarn Clovis, CA 93619

| NUMBER:    |  |
|------------|--|
| APPLICANT: |  |
| PHONE:     |  |

| PROPERTY LOCATION:                             |                                      |                  |                                  |                        |
|--|--------------------------------------|------------------|----------------------------------|------------------------|
| APN(s):  | ALCC: N                              | ioYes #          | VIOLATION NO<br>MILE OF CITY: No |                        |
| APN(s):  CNEL: NoYes(level                     | ) LUW WATER: No Yes                  | WITHIN ½         | WILE OF CITY: No                 | Yes                    |
| ZONE DISTRICT.                                 | _;                                   | HOMESI           | I E DECLARATION REQ'D.           | : NoYes                |
| LOT STATUS:                                    | may ( ) I amal Nama Oamita           | miner late ( ) F | head Baylow Bestel (see 5)       | #22Cl                  |
| Zoning: ( ) Confor                             | ms; ( ) Legal Non-Confor             | ming lot; ( ) L  | Jeed Review Reg'd (see Fo        | orm #236)              |
| Merger: May be sub                             | bject to merger: NoYe                | 2S ZIVI#         | initiated in p                   | d (ees Ferm #226)      |
| Map Act: ( ) Lot of i                          | Rec. Map; ( ) On '72 rolls;          | ( ) Other        | ; ( ) Deeds Req                  | a (see Form #236)      |
| SCHOOL FEES: No Yes_<br>FMFCD FEE AREA: ( ) Ou | _ DISTRICT:                          |                  | PERIVIT JACKET: I                | vores                  |
| PROPOSAL_                                      | tside ( ) District No.: _            |                  | FLOOD PRONE: NO                  | 5res                   |
| PROPOSAL                                       |                                      |                  |                                  |                        |
| COMMENTS:                                      |                                      |                  |                                  |                        |
| ORD. SECTION(S):                               | B                                    | 3 <b>Y</b> :     | DATE:                            |                        |
|  |                                      |                  |                                  |                        |
| <b>GENERAL PLAN POLICIES:</b>                  |                                      | <u>PI</u>        | ROCEDURES AND FEES:              |                        |
| LAND USE DESIGNATION:                          | ( )                                  | GPA:             | ( )MINOR VA                      | <u> </u>               |
| COMMUNITY PLAN:                                | ( ),                                 | AA:              | ( )HD:                           |                        |
| REGIONAL PLAN:                                 | ( )(                                 | CUP:             | ( )AG COMM                       | <u> </u>               |
| SPECIFIC PLAN:                                 | ( )                                  | DRA:             | ( )ALCC:                         |                        |
| SPECIAL POLICIES:                              | ( )                                  | VA:              | ( )IS/PER*:                      |                        |
| SPHERE OF INFLUENCE:                           | ( ),                                 | AT:              | ( )Viol. (35%)                   | :                      |
| ANNEX REFERRAL (LU-G17/                        | MOU): ( )                            | TT:              |                                  |                        |
|  |                                      |                  | Filing Fee: \$                   |                        |
| COMMENTS:                                      |                                      | Pre-App          | Filing Fee: \$<br>Dication Fee:  | - \$247.00             |
|  |                                      | Total Co         | ounty Filing Fee:                |                        |
| EII ING DECLIDEMENTS.                          |                                      | TUED EII INO FI  | EE6.                             |                        |
| FILING REQUIREMENTS:                           | <u>0</u>                             | THER FILING FI   | <u>EE3.</u>                      |                        |
| ( ) Land Use Applications                      |                                      |                  | nventory Fee: \$75 at time       |                        |
| ( ) This Pre-Application Re                    |                                      |                  | Southern San Joaquin Valle       |                        |
| ( ) Copy of Deed / Legal De                    |                                      |                  | & Wildlife (CDFW):(\$50+\$2,     |                        |
| ( ) Photographs                                | (S                                   |                  | Fresno County Clerk for pas      |                        |
| ( ) Letter Verifying Deed R                    |                                      |                  | to IS closure and prior to set   |                        |
|  | s* * Upon review of projec           |                  |                                  | may be required.       |
|  | olded to 8.5"X11") + 1 - 8.5         |                  |                                  |                        |
|  | s - 4 copies (folded to 8.5")        |                  | 11" reduction                    |                        |
| ( ) Project Description / Op                   | perational Statement (Type           | ed)              |                                  |                        |
| ( ) Statement of Variance I                    | -indings                             |                  | PLU # 113 Fee                    | e: <b>\$247.00</b>     |
| ( ) Statement of Intended U                    | Jse (ALCC)                           |                  | Note: This fee will apply        | to the application fee |
| ( ) Dependency Relationsh                      | nip Statement                        |                  | if the application is subm       |                        |
| ( ) Resolution/Letter of Re                    | lease from City of                   |                  | months of the date on the        | is receipt.            |
| ( ) Nitrogen Loading Analy                     | sis or RWQCB supplement              | ital treatment   |                                  |                        |
| BY:  | DATE:                                |                  |                                  |                        |
| PHONE NUMBER: (559)                            |                                      |                  |                                  |                        |
| • ,  |                                      | O ADDI V         |                                  |                        |
|  | REQUIREMENTS MAY ALSO                |                  |                                  |                        |
| ( ) COVENANT<br>( ) MAP CERTIFICATE            | ( ) SITE PLAN RE<br>( ) BUILDING PLA |                  |                                  |                        |
| ( ) PARCEL MAP                                 | ( ) BUILDING PER                     |                  |                                  |                        |
| ( ) FINAL MAP                                  | ( ) WASTE FACIL                      |                  |                                  |                        |
| ( ) FMFCD FEES                                 | ( ) SCHOOL FEES                      |                  |                                  |                        |
| ( ) ALUC or ALCC                               | ( ) OTHER (see rev                   |                  |                                  | OVER                   |

#### OTHER PERMIT REQUIREMENTS AND/OR FEES

Although the primary purpose of the Pre-application Review is to identify the zoning ordinance application(s) required for your proposed project, our staff also makes every effort to identify other requirements or procedures that you may have to address in order to complete the project. We know how important it is for you to identify all of the steps, requirements and fees that may be encountered. During a pre-application meeting, the bottom portion of the "Pre-application Review" (see reverse side) will be used for that purpose. Items checked at the bottom of the form reference other clearances, applications or permit requirements that will involve additional fees. Some of these fees may be substantial, as shown in the examples cited below.

Drainage Ordinance: Fees range from \$500/acre to \$15,000/acre.

(Fee determination is made during the application review

process.)

Site Plan Review (SPR): Fees range from \$3,911 to \$13,691 depending on the size of

the area being developed.

School District: Fees vary and are set by each district. The most common

fees are about \$2.00/square-foot for residential construction, and \$0.30/square-foot for commercial and industrial buildings.

(Contact the applicable school district.)

Despite our best efforts at the pre-application meeting, it is not always possible to identify all of the requirements or fees that may be applicable to your project. Certain requirements, for example, may be identified during the application review process when we obtain comments from reviewing agencies such as the Air Pollution Control District, the California Regional Water Quality Control Board, the Fire Protection District, Water and Sewer Districts, and the County Health Department. It is important to recognize that your project may be subject to the permit and fee requirements of these and other agencies. We encourage you to contact these agencies to obtain current fee and permit information that may apply. In addition to the above, a Public Facility Impact Fee and Regional Transportation Mitigation Fee may also be assessed at building permit issuance.

If you have questions regarding any of the matters discussed above, we encourage you to discuss them with staff prior to submitting your application. A contact person and their phone number are listed on the front of this form.



**INSTRUCTIONS** 

# County of Fresno

DEPARTMENT OF PUBLIC WORKS AND PLANNING STEVEN E. WHITE, DIRECTOR

#### INITIAL STUDY APPLICATION

# Answer all questions completely. An incomplete form may delay processing of your application. Use additional paper if necessary and attach any supplemental information to this form. Attach an operational statement if appropriate. This

information to this form. Attach an operational statement if appropriate. This application will be distributed to several agencies and persons to determine the potential environmental effects of your proposal. Please complete the form in a legible and reproducible manner (i.e., USE BLACK INK OR TYPE).

OFFICE USE ONLY

IS No. \_\_\_\_\_

Project
No(s). \_\_\_\_\_

Application Rec'd.: \_\_\_\_

| legi       | ible and reproducible manner (i.e., USE BLA | ICK INK OR TYPE). |                          |
|------------|---|-------------------|--------------------------|
| <u>GE</u>  | ENERAL INFORMATION                          |                   | n-ing (800)              |
| 1.         | Property Owner: Mary G                      | Marshall Phon     | e/Fax <u>559 900 846</u> |
|            | Mailing Address: 2005 Well & Street         | varn R Cloubs     | CA 93619<br>State/Zip    |
| 2.         | $\alpha$                                    |                   |                          |
|            | Mailing PD BOX 518 Street                   | Prather<br>City   | CA 9365  <br>State/Zip   |
| <i>3</i> . | Representative:                             | Phone.            | /Fax:                    |
|            | Mailing<br>Address:Street                   | City              | State/Zip                |
| 4.         | Proposed Project: 2nd res                   | idense            |                          |
| 5.         | Project Location: Foothill of               | Fresno County     | above Clovis             |
| 6.         | Project Address: 26005 W                    | Sellbarn Rd       |                          |
| <i>7</i> . | Section/Township/Range:/                    |                   | size: <u>Ecores</u>      |
| 9.         | Assessor's Parcel No. 118-191-0             | 4                 | OVER                     |

| 10. | Land Conservation Contract No. (If applicable):   |
|-----|---|
| 11. | What other agencies will you need to get permits or authorization from:   |
|     | LAFCo (annexation or extension of services) CALTRANS Division of Aeronautics Water Quality Control Board Other Other  |
| 12. | Will the project utilize Federal funds or require other Federal authorization subject to the provisions of the National Environmental Policy Act (NEPA) of 1969? Yes No   |
|     | If so, please provide a copy of all related grant and/or funding documents, related information and environmental review requirements.  |
| 13. | Existing Zone District <sup>1</sup> :   |
| 14. | Existing General Plan Land Use Designation <sup>1</sup> :   |
|     | VIRONMENTAL INFORMATION  Present land use: Residence  Describe existing physical improvements including buildings, water (wells) and sewage facilities, roads, and lighting. Include a site plan or map showing these improvements: |
|     | Describe the major vegetative cover: Orass Och, Bull Pine  Any perennial or intermittent water courses? If so, show on map:   |
|     | Is property in a flood-prone area? Describe:  |
| 16. | Describe surrounding land uses (e.g., commercial, agricultural, residential, school, etc.):  North: Ogricultural  East: Ogricultural  |
|     | West: Kesi Clential   |

| Wha        | ut land use | e(s) in the area may impact your project?: NONC   |
|------------|-------------|---|
| Tran       | nsportation | n:  |
| NOT        |             | information below will be used in determining traffic impacts from this project. The doalso show the need for a Traffic Impact Study (TIS) for the project. |
| <i>A</i> . |             | itional driveways from the proposed project site be necessary to access public roads?  Yes No   |
| В.         | Daily tra   | affic generation:   |
|            | I.          | Residential - Number of Units  Lot Size  Single Family  Apartments  |
|            | II.         | Commercial - Number of Employees  Number of Salesmen  Number of Delivery Trucks  Total Square Footage of Building   |
|            | III.        | Describe and quantify other traffic generation activities:  |
| Desc       | eribe any s | source(s) of noise from your project that may affect the surrounding area: <u>\\\\\\\\\\\\\\\\\\\\\\\\\\\\\\\\\\\\</u>                                      |
| Desc       | eribe any s | cource(s) of noise in the area that may affect your project: <u>NONE</u>  |
| Desc       | ribe the p  | robable source(s) of air pollution from your project: <u>None</u>   |

| 2.4          | A stituted and an action of a local facility of the second facility |
|--------------|---|
| 24.          | Anticipated volume of water to be used (gallons per day)2: Gallons  |
| 25.          | Proposed method of liquid waste disposal:  (x) septic system/individual  ( ) community system³-name   |
|              | Estimated volume of liquid waste (gallons per day) <sup>2</sup> : 30gallons   |
| 27.          | Anticipated type(s) of liquid waste: Nousehold  |
| 28.          | Anticipated type(s) of hazardous wastes <sup>2</sup> :  |
| 29.          | Anticipated volume of hazardous wastes <sup>2</sup> :   |
| <i>30</i> .  | Proposed method of hazardous waste disposal <sup>2</sup> :  |
| <i>31</i> .  | Anticipated type(s) of solid waste: Poof  |
| <i>32</i> .  | Anticipated amount of solid waste (tons or cubic yards per day): 2 cypd (I don't megsive i  |
| <i>33. 2</i> | Anticipated amount of waste that will be recycled (tons or cubic yards per day):  |
| 34.          | Proposed method of solid waste disposal: Septic   |
| <i>35</i> .  | Fire protection district(s) serving this area: Hurley Fire Station  |
| 36.          | Has a previous application been processed on this site? If so, list title and date:   |
| <i>37</i> .  | Do you have any underground storage tanks (except septic tanks)? Yes No   |
| 38.          | If yes, are they currently in use? Yes No   |
| To 1         | THE BEST OF MY KNOWLEDGE, THE FOREGOING INFORMATION IS TRUE.  |
| Sic          | Monitor Remna 6-27-23  MATURE DATE  |

(Revised 12/14/18)

<sup>&</sup>lt;sup>1</sup>Refer to Development Services and Capital Projects Conference Checklist

<sup>&</sup>lt;sup>2</sup>For assistance, contact Environmental Health System, (559) 600-3357

<sup>&</sup>lt;sup>3</sup>For County Service Areas or Waterworks Districts, contact the Resources Division, (559) 600-4259

#### NOTICE AND ACKNOWLEDGMENT

#### INDEMNIFICATION AND DEFENSE

The Board of Supervisors has adopted a policy that applicants should be made aware that they may be responsible for participating in the defense of the County in the event a lawsuit is filed resulting from the County's action on your project. You may be required to enter into an agreement to indemnify and defend the County if it appears likely that litigation could result from the County's action. The agreement would require that you deposit an appropriate security upon notice that a lawsuit has been filed. In the event that you fail to comply with the provisions of the agreement, the County may rescind its approval of the project.

#### STATE FISH AND WILDLIFE FEE

State law requires that specified fees (effective January 1, 2023: \$3,839.25 for an EIR; \$2,764.00 for a Mitigated/Negative Declaration) be paid to the California Department of Fish and Wildlife (CDFW) for projects which must be reviewed for potential adverse effect on wildlife resources. The County is required to collect the fees on behalf of CDFW. A \$50.00 handling fee will also be charged, as provided for in the legislation, to defray a portion of the County's costs for collecting the fees.

The following projects are exempt from the fees:

- 1. All projects statutorily exempt from the provisions of CEQA (California Environmental Quality Act).
- 2. All projects categorically exempt by regulations of the Secretary of Resources (State of California) from the requirement to prepare environmental documents.

A fee exemption may be issued by CDFW for eligible projects determined by that agency to have "no effect on wildlife." That determination must be provided in advance from CDFW to the County at the request of the applicant. You may wish to call the local office of CDFW at (559) 222-3761 if you need more information.

Upon completion of the Initial Study you will be notified of the applicable fee. Payment of the fee will be required before your project will be forwarded to the project analyst for scheduling of any required hearings and final processing. The fee will be refunded if the project should be denied by the County.

Applicant's Signature

(0 - 28 - 23 Date

G:\\4360Devs&Pln\PROJSEC\PROJDOCS\TEMPLATES\IS-CEQA TEMPLATES\INITIAL STUDY APP.DOTX



## COUNTY OF FRESNO DEPARTMENT OF PUBLIC WORKS AND PLANNING **DEVELOPMENT SERVICES DIVISION**



#### **WATER TEST CERTIFICATION FORM**

| Well Owner   | WELL LOCATION   |  |  |  |
|--|---|--|--|--|
| Name: MARY GRACE MAY Shall   | Address: 26005 Wellbarn RD                                |  |  |  |
| Address: 26005 CUE ILDAEN RD   | City: Clovis (A 93619                                     |  |  |  |
| i .  |   |  |  |  |
| City: Claus State: CA Zip: 93619   | APN: 118_191 - 09PS:                                      |  |  |  |
| Well   | Information   |  |  |  |
| Completion Report No: □ Attached is Depth: □ N/A   |   |  |  |  |
| Anticipated Service Connections:   Single Dwelling   | Main and secondary dwelling 2 wells                       |  |  |  |
| Test Equip   | MENT INFORMATION  |  |  |  |
| Test Pump Model & HP: Goulos 12He Sopra  | Permanent Pump   Test Pump U                              |  |  |  |
| Pump Setting: 200' Sounding Tube Size & Depth: 2/4" - 3  | Oischarge Piping: / 100 Feet from Well Head               |  |  |  |
| Flow Meter Model: <u>Badger</u>  | Flow Meter Serial No: 21169 4384                          |  |  |  |
| Test NumberTest  | r Summary  □ Original Test □ Repeat Test                  |  |  |  |
| Date & Time Building Official Notified: 10-20-2323   |   |  |  |  |
| Date & Time of Last Pumping Prior to Test: 10 ~15 - 20 23  |   |  |  |  |
| Date & Time Static Water Level Measured: 10-24-2023 Depth: 23  |   |  |  |  |
| Date & Time Pumping Began: 10 - 24 - 2023 6:30 Arr Date & Time Pumping Ended: 10 - 24 - 20 2 3   |   |  |  |  |
| Total Pumping Time: Thes Hours / Minutes 3:30 PM   |   |  |  |  |
|  |   |  |  |  |
| Total Volume Pumped: 2980 Gallons  Final Discharge Rate: GPM over last 60 minutes of test  |   |  |  |  |
|  |   |  |  |  |
| Allowable Yield: 6-9 (Final Control of Contr |   |  |  |  |
| SWL: 26 after 27 min Hours / Minutes (mus  |   |  |  |  |
| Did SWL return to within prescribed level within allotted time? ΣΥ ex<br>Required Attachments Included: tχPumping Data Sheet   | s □ No (if No, well fails test)  Recovery Data Sheet      |  |  |  |
| CERTIFICAT  I, the undersigned, state that this report is complete and accurate  | rion Statement<br>to the best of my knowledge and belief. |  |  |  |
| Company Name: 359 pwnp Service   | License: 1073902  |  |  |  |
| By: John Estrada   | Phone: 559-940-1416                                       |  |  |  |
| Sign: da Ede   | Date: 10/24/2023  |  |  |  |
| Fresno County Office Use Only  |   |  |  |  |
| Approved By TOMBAT?  | Certified Yield*: 6.9 GPM                                 |  |  |  |
| Date: 1 70 2023  | Minimum 2,000 Gallon Storage: Required Not Required       |  |  |  |
| Förm F-372 (Rev 07/10)   |   |  |  |  |

Store in a cool, dry place, in a box or tupperware container with a lid to keep them fresh.

## FRESNO COUNTY WELL YIELD PUMPING TEST DATA SHEET

| COMPANY:    | 559     | Pinnp | Service   |              |
|-------------|---------|-------|-----------|--------------|
| ADDRESS:    | 5553    | 5.6   | irean was | o ave        |
| LICENSE NO: | 1023902 |       | PHONE NO: | 559-940-1416 |

REPORT NUMBER: DATE: 10/24/2023

WELL OWNER: MARY GIAGE MASSLAIL

WELL LOCATION: 26005 Wellbard RD APN: 118-191-04

| TIME     | CUMULATIVE | 7      | CHANGE         | METER  | GALLONS  | GALLONS | FLOW/ |
|----------|------------|--------|----------------|--------|----------|---------|-------|
|          | TIME       | DEPTH  | O III WOL      |        | (period) | (total) | GPM   |
| 9:30 Am  |            | 23     |                | 184100 |          |         |       |
| 6:35     | 5          | 33     | - 10           | 18438  | 28       | ZS      | 5.6   |
| ê: 40    | 16         | 36"    | - 3"           | 14478  | 40       | 68      | 90    |
| 8:45     | 15         | 37"    | l- i-          | 18512  | 34       | icZ     | 6.8   |
| 8:50     | 20         | 3 9.6" | -:5            | 18549  | 37       | 139     | 7.4   |
| 8:55     | 25         | 38.6   | -1-            | 19585  | 36       | 175     | 7.2   |
| 4:00     | 30         | 39-    | 5              | 18622  | 37       | 212     | 7.4   |
| 9:e5     | 35         | 40-    | -1             | 1865.8 | 36       | 248     | 7.2   |
| 9:10     | 40         | 40'    | de             | (3694  | 36       | 284     | 7.2   |
| 9:15     | 45         | 40'    | Ø              | 18731  | 37       | 321     | 7.4   |
| 9:20     | 50         | 41'    | -1             | 18767  | 36       | 357     | 7.2   |
| 9:25     | 55         | 41.6   | .5             | 18803  | 36       | 393     | 7.2   |
| 9:30     | 60         | 42     | - ,5           | 18839  | 36       | 429     | 7.2   |
| 9:45     | 75         | 44     | -2'            | 18947  | 108      | 537     | 7.2   |
| 10:00    | 90         | 45.5   | -1.5           | 19056  | 109      | 646     | 7.2   |
| 10:15    | 105        | 46.6   |                | 19165  | 109      | 755     | 7.2   |
| 10:30    | 120        | 48     | -1.5           | 19273  | 108      | 863     | 7.2   |
| 11:00    | 150        | 华鲜'51' | <del>~</del> 3 | 19488  | 215      | 1078    | 7.2   |
| 11:30    | 180        | 56     | -5             | 19704  | 216      | 1294    | 7.2   |
| 12:30 pm | 240        | kZ"    | -6             | 20128  | 424      | 1718    | 7.0   |

| COMMENTS: |  |  |
|-----------|--|--|
|           |  |  |
|           |  |  |

SHEET OF 2

Inspectors Initials:

## FRESNO COUNTY WELL YIELD WATER LEVEL RECOVERY DATA SHEET

|   |                    |   |   |    | ERVICE           |            |   |  |
|---|--------------------|---|---|----|------------------|------------|---|--|
| ADDRESS:                                | <u>       \$55</u> | 2 5                                     | . G1e                                   | ev | rwood 1          | lve        |   |  |
| LICENSE NO:                             | 102                | 390Z                                    |   | PH | ONE NO:55        | 9-940.     | 1416                                    |  |
| REPORT NUME                             | BER:               |   |   |    | DATE             | : 10/24    | 2.023                                   |  |
| WELL OWNER                              | : MAR              | 1 GIBI                                  | E MI                                    | 41 | Shall            |            |   |  |
| WELL LOCATION                           | ON: 260            | 05 W                                    | usadlis                                 |    | RD APN:          | 118-19     | 1-04                                    | -                                      |
|   |                    |   |   |    | URS / MINUTES    |            |   |  |
| DATE AND TIM                            | E OF STATIC        | WATER                                   | EVEL:                                   | 10 | 124/2023         | 1_8:3      | 30                                      | AM/PI                                  |
|   |                    |   |   |    | WATER LEVE       |            |   |  |
|   |                    |   |   |    | 90% OF TOTA      |            |   |  |
|   |                    | 100                                     |   |    | RIBED OFF TIME   |            |   |  |
| ,,,,,,,,,,,,,,,,,,,,,,,,,,,,,,,,,,,,,,, | Will Will En       | Section V lander V 11                   | 1 201 1 1 1 1 1 1 1 1 1 1 1 1 1 1 1 1 1 |    | 11020 011 111112 |            |   |  |
| TIME                                    | CUMULATIVE         | DEPTH TO<br>WATER                       | CHANGE                                  |    | TIME             | CUMULATIVE | DEPTH TO<br>WATER                       | CHANGE                                 |
| 3:30pm                                  |                    | 69-                                     |   |    |                  | 11         |   |  |
| 3'35                                    | 5 min              | 54                                      | 15'                                     |    |                  |            |   |  |
| 3.40                                    | 10 mil             | 37'                                     | 17                                      |    |                  |            |   |  |
| 3:45                                    | 15 m. 21           | -                                       | 3'6"                                    |    |                  |            |   |  |
| 3:55                                    | 25 mis             | 26'                                     | 1.6"                                    |    |                  |            |   |  |
|   |                    |   |   |    |                  |            |   |  |
|   |                    |   |   |    |                  |            |   |  |
|   |                    |   |   |    |                  |            |   |  |
|   |                    |   |   |    |                  |            |   |  |
|   |                    |   |   |    |                  |            |   | -                                      |
|   |                    |   |   | -  |                  |            |   |  |
|   |                    |   |   | 1  |                  |            |   | ······································ |
|   |                    |   |   | ĺ  | <u> </u>         | ì          |   |  |
| COMMENTS:                               |                    |   |   |    |                  |            |   |  |
|   |                    | *************************************** |   |    |                  |            |   |  |
|   |                    |   |   |    |                  | *****      | *************************************** |  |
|   |                    |   | SHEET                                   | 1  | OF               | insne      | ctors Initial                           | s:                                     |

|                                    | STORAGE  |  |  |  |  |  |
|------------------------------------|--|--|--|--|--|--|
| H2O, cocoa butter, shea butter     | H2O, cocoa butter, shea butter   | H2O, cocoa butter, shea butter                 |  |  |  |  |
| sunflower oil, Xyliance, cetyl     | sunflower oil, Xyliance, cetyl   | sunflower oil, Xyliance, cetyl                 |  |  |  |  |
| alcohol. glycerin, geoguard,       | alcohol. glycerin, geoguard,   | alcohol. glycerin, geoguard,                   |  |  |  |  |
| Lavender eo, peppermint eo         | Lavender eo, peppermint eo   | Lavender eo, peppermint eo                     |  |  |  |  |
| xanthan gum, vit E                 | xanthan gum, vit E   | xanthan gum, vit E                             |  |  |  |  |
| lusbectors luitisls:               |  |  |  |  |  |  |
| H2O, cocoa butter, shea butter     | H2O, cocoa butter, shea butter   | H2O, cocoa butter, shea butter                 |  |  |  |  |
| sunflower oil, Xyliance, cetyl     | sunflower oil, Xyliamod Scetyl   | sunflower oil, Xyliance, cetyl                 |  |  |  |  |
| alcohol. glycerin, geoguard,       | alcohol. glycerin, geoguard,   | alcohol. glycerin, geoguard,                   |  |  |  |  |
| Lavender eo, peppermint eo         | Lavender eo, peppermint eo   | -Lavender-eo, peppermint eo                    |  |  |  |  |
| xanthan gum, vit E                 | xanthan gum, vit E   | - xanthan gum, vit E                           |  |  |  |  |
| Xamuai gam, vi L                   |  | ,  |  |  |  |  |
| H2O, cocoa butter, shea butter     | H2O, cocoa butter, shea butter   | H2O, cooqalbutten shea butter                  |  |  |  |  |
| sunflower oil, Xyliance, cetyl     | sunflower oil, Xyliance, cetyl   | sunflower oil, Xyliance, cetyl                 |  |  |  |  |
| alcohol. glyderin, geogulard,      | alcohol glycerin, geoguard,  | alcohol. glycerin, geloguard,                  |  |  |  |  |
| Lavender ed, peppermint eo         | Lavender eo, peppermint eo   | Lavender eo, peppermint eo                     |  |  |  |  |
| xanthan gum, vit E                 | xanthan gum, vit E   | xanthan gum, vit E                             |  |  |  |  |
|                                    |  |  |  |  |  |  |
| H2O, cocoa butter, shea butter     | H2O, cocoa butter, shea butter   | H2O, cocoa butter, shea butter                 |  |  |  |  |
| sunflower oil, Xyliance, cetyl     | sunflower oil, Xyliance, cetyl   | sunflower oil, Xyliance, cetyl                 |  |  |  |  |
| alcohol glyderin, geoguard,        | alcohol glycerin, geoguard,  | alcohol. glycerin, geoguard,                   |  |  |  |  |
| Lavender ed, peppermint eo         | Lavender eo, peppermint eo   | Lavender eo, peppermint eo                     |  |  |  |  |
| xanthan gurn, vit E                | xanthan gum, vit E   | xanthan gum, vit E                             |  |  |  |  |
|                                    |  |  |  |  |  |  |
| H2O cocoa butter, shea butter      | H2O, cocoa butter, shea butter   | H2O, cocoa butter, shea butter                 |  |  |  |  |
| sunflower oil, Xyliance, cetyl     | sunflower oil, Xyliance, cetyl   | sunflower oil, Xyliance, cetyl                 |  |  |  |  |
| alcohol. glyderin, geoguard,       | alcohol glycerin, geoguard,  | alcohol. glycerin, geoguard,                   |  |  |  |  |
| Lavender eo, peppermint eo         | Lavender-eo, peppermint-eo   | Lavender eo, peppermint eo                     |  |  |  |  |
| xanthan gum, vit E                 | xanthan gum, vit E   | xanthan gum, vit E                             |  |  |  |  |
|                                    |  |  |  |  |  |  |
| H2O, cocoa butter, shea butter     | H2O, cocoa butter, shea butter   | H2O, cocoa butter, shea butter                 |  |  |  |  |
| sunflower oil, Xyliance, cetyl     | sunflower oil, Xyllance, cetyl   | sunflower oil, Xyliance, cetyl                 |  |  |  |  |
| alcohol, glyderin, geoguard,       | alcohol, glycerin, geoguard,   | alcohol. glycerin, geoguard,                   |  |  |  |  |
| Lavender eo, peppermint eo         | Lavender eo, peppermint eo   | Lavender eo, peppermint eo                     |  |  |  |  |
| xanthan gurh, vit E                | xanthan gum, vit E   | xanthan gum, vit E                             |  |  |  |  |
|                                    |  |  |  |  |  |  |
| H2O, cocoa butter, shea butter .   | H2O, cocoa butter, shea butter   | H2O, cocoa butter, shea butter                 |  |  |  |  |
| sunflower of, Xyliance, cetyl>17   | 0 8 Suntitower dii, Xyilance, Lethi 076  | sunflower oil, Xyljance, cetyl                 |  |  |  |  |
| alcohol gyrcennageogward, Z. //>   | 59 Jalcohol. glycerin, geoguard, 595   | alcohol. gbycerin; geoguard,                   |  |  |  |  |
| Lavender ed peppermint co          | Lavender-eq-perpermint-ep  | avender eo peppermint eo<br>xanthan gunz vit E |  |  |  |  |
| xanınan quin, vit E                | Shanthan gum, vit E  | xanthan gunz vit E                             |  |  |  |  |
| M99 (Istof) (borneq)               | 1 214411   |  |  |  |  |  |
| H20 MOCHa bander she a bander 149  | MILETIVE JEPTING BOLD HTGE STATEMENT | 7,120,00000                                    |  |  |  |  |
| sunflower oil, Xyliance, cetyl     | sunflower oil, Xyliance, cetyl   | sunflower oil, Xyliance, cetyl                 |  |  |  |  |
| alcohol. glycerin, geoguard,       | alcohol. glycerin_geoguard   | alcohol. glycerin, geoguard,                   |  |  |  |  |
| Lavender eo, peppermint & 3        | Ned Lavender eo, peppermint eo   | LavendePeo, peppermint eo                      |  |  |  |  |
| xanthan gum, vit E                 | xanthan gum, vit E   | xanthan gum, vit E                             |  |  |  |  |
|                                    | MARY GIRLE MARGENALL   | METT OMMEK:                                    |  |  |  |  |
| H2O, cocoa butter, shea butter     | H2O, cocoa butter, shea butter   | H2O, cocoa butter, shea butter                 |  |  |  |  |
| sunflower oil, Xyliance, cetyl     | sunflower oil, Xyliance, cetyl   | sunflower oil, Xyliance, cetyl                 |  |  |  |  |
| alcohol. glycerin, geogyard;   o / | :∃_L∀@lcohol. glycerin, geoguard,  | :alganologiyseria.geoguard,                    |  |  |  |  |
| Lavender eo, peppermint eo         | Lavender eo, peppermint eo   | Lavender eo, peppermint eo                     |  |  |  |  |
| xanınan gum, vit E                 | xanınan gum, vit E   | -xanthan gum, vit E                            |  |  |  |  |
|                                    |  |  |  |  |  |  |
| 914-PAS.                           | 023902 PHONE NO: 559   | FICENSE NO:                                    |  |  |  |  |
| SUA                                | 2223 S. GIERNADD   | ADDRESS:                                       |  |  |  |  |
| ~! V                               | (7) 2 (2)  |  |  |  |  |  |
|                                    | SSG PWMP SECURICE  | COMPANY:                                       |  |  |  |  |
|                                    |  |  |  |  |  |  |

SIUKAUE

## FRESNO COUNTY NOTIFICATION OF RESIDENTIAL WELL YIELD TEST

Please complete form and send by fax, email, or regular mail to the following:

County of Fresno
Department of Public Works and Planning
Water & Natural Resources Division
2220 Tulare Street, 6th Floor
Fresno, California 93721

PHONE: (559) 600-4292 Email: waterandnaturalresources@fresnocountyca.gov

Properly completed form MUST BE RECEIVED BY THE BUILDING OFFICIAL A MINIMUM OF 48 HOURS BEFORE beginning the test. WELL OWNER Name: Address: WELL LOCATION 26005 Address: 200 well City: □ New Parcel APN: 118-191-04 Special Directions or Instructions: Selvice Company: 93616 Address: Mrs 2 License No: Phone No: 8:00 Test is Scheduled to begin on. I have read and understand Fresno County prescribed testing protocol and acknowledge I am responsible for gathering, recording, and submitting all data for this test. Bulnet Print Name:

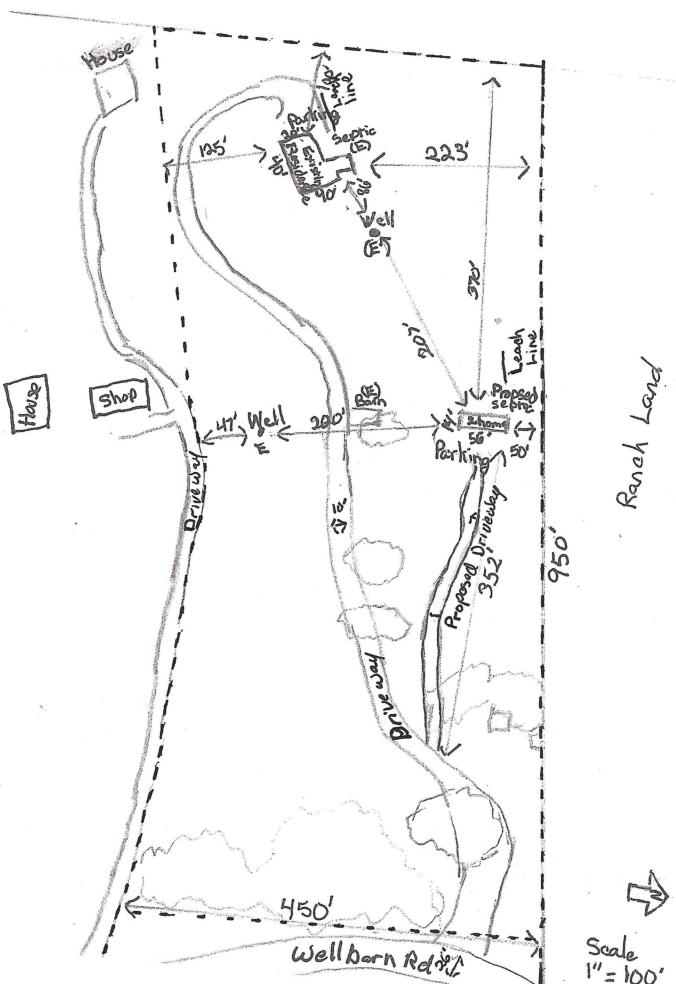
## FRESNO COUNTY NOTIFICATION OF RESIDENTIAL WELL YIELD TEST

Please complete form and send by fax, email, or regular mail to the following:

County of Fresno
Department of Public Works and Planning
Water & Natural Resources Division
2220 Tulare Street, 6th Floor
Fresno, California 93721

PHONE: (559) 600-4292 m Email: waterandnaturalresources@fresnocountyca.gov

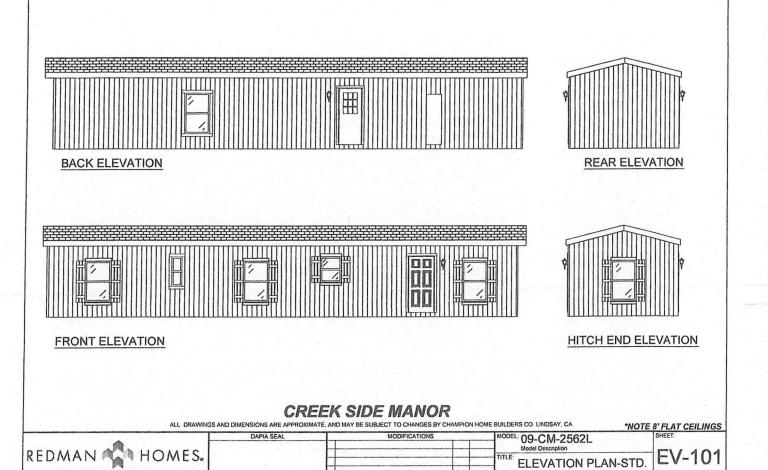
Properly completed form MUST BE RECEIVED BY THE BUILDING OFFICIAL A MINIMUM OF 48 HOURS BEFORE beginning the test. WELL OWNER Name: Address: WELL LOCATION wellbarn 20 Address: Zwo well City: ☐ New Parcel APN: 119-191-04 Special Directions or Instructions: Selvice Company: S. Green Woon Address: 1022902 License No: Phone No: Test is Scheduled to begin on 10 / 24 / 2023 at 8:00 I have read and understand Fresno County prescribed testing protocol and acknowledge I am responsible for gathering, recording, and submitting all data for this test. Title Bulner Print Name:



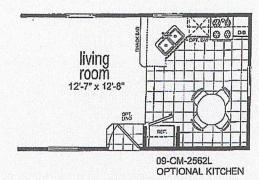
Scale 1"=100"

DRAWN BY: A. Hernandez DATE: 10-21-14

SCALE: 1/8" = 1'-0" APPLICABLE MODEL #



CHAMPION 840 W. Palm Ave. Lindsay, CA 93247



56'-0"

| MANAMANA | Grand | G

