

County of Fresno

DEPARTMENT OF PUBLIC WORKS AND PLANNING STEVEN E. WHITE, DIRECTOR

DATE: September 29, 2023

TO: Department of Public Works and Planning, Attn: Steven E. White, Director

Department of Public Works and Planning, Attn: Bernard Jimenez,

Planning and Resource Management Officer

Department of Public Works and Planning, Attn: William M. Kettler,

Deputy Director of Planning

Development Services and Capital Projects, Attn: Chris Motta, Division Manager

Development Services and Capital Projects, Attn: Tawanda Mtunga,

Principal Planner

Development Services and Capital Projects, Current/Environmental Planning, Attn: David Randall, Senior Planner

Development Services and Capital Projects, Policy Planning, Attn:

Mohammad Khorsand, Senior Planner

Development Services and Capital Projects, Zoning & Permit Review, Attn: James Anders, Senior Planner/Daniel Gutierrez, Senior

Planner

Development Services and Capital Projects, Development Engineering, Attn: Laurie Kennedy, Office Assistant III

Water and Natural Resources Division, Attn: Augustine Ramirez, Division Manager

Water and Natural Resources Division, Attn: Roy Jimenez, Senior Planner

Water and Natural Resources Division, Transportation Planning, Attn:

Hector Luna, Senior Planner/Darren Findley, Senior Engineering Technician/Brody Hines, Planner

Water and Natural Resources Division, Community Development, Attn: Yvette Quiroga, Principal Planner

Design Division, Attn: Mohammad Alimi, Division Manager; Erin Haagenson, Principal Staff Analyst

Resources Division, Attn: Daniel Amann, Interim Division Manger

Resources Division, Special Districts, Attn: Christopher Bump, Principal Staff Analyst,

Road Maintenance and Operations Division, Attn: Wendy Nakagawa, Supervising Engineer

Department of Public Health, Environmental Health Division, Attn: Deep Sidhu, Supervising Environmental Health Specialist; Kevin Tsuda, Environmental Health Specialist;

Agricultural Commissioner, Attn: Melissa Cregan

Sheriff's Office, Attn: Captain Ryan Hushaw, Adam Esmay, Kevin Lolkus, Lt. Brandon Purcell

CA Highway Patrol (CHP), Attn: Captain Kevin Clays

Dumna Wo Wah Tribal Government, Attn: Robert Ledger, Tribal Chairman/Eric Smith, Cultural Resources Manager/Chris Acree, Cultural Resources Analyst

Picayune Rancheria of the Chukchansi Indians, Attn: Heather Airey/Cultural Resources Director

Santa Rosa Rancheria Tachi Yokut Tribe, Attn: Ruben Barrios, Tribal Chairman, Director/Shana Powers, Cultural Director

Table Mountain Rancheria, Attn: Robert Pennell, Cultural Resources Director

Pacific Gas and Electric, Centralized Review Team, Attn: PGEPlanReview@pge.com

FROM: Alyce Alvarez, Planner

Development Services and Capital Projects Division

SUBJECT: Amendment Application No. 3863 and Initial Study No. 8471

APPLICANT: Dale G. Mell & Associates

DUE DATE: Monday October 16, 2023

The Department of Public Works and Planning, Development Services and Capital Projects Division is reviewing the subject application proposing to Rezone a 6-acre parcel in the AL-20 (Limited Agricultural, 20-acre minimum parcel size) Zone District to the R-A (Single Family Residential Agricultural) Zone District with the intent of creating 4 equal size lots.

The subject parcel is located on the southeast corner of West Jefferson Avenue and South Clara Avenue approximately 2.5-miles from the City of Fresno. (APN: 334-390) (227 W. Jefferson Ave) (Sup. Dist. 1).

The Department is also reviewing for environmental effects, as mandated by the California Environmental Quality Act (CEQA) and for conformity with plans and policies of the County.

Based upon this review, a determination will be made regarding conditions to be imposed on the project, including necessary on-site and off-site improvements.

We must have your comments by **October 16e, 2023**. Any comments received after this date may not be used.

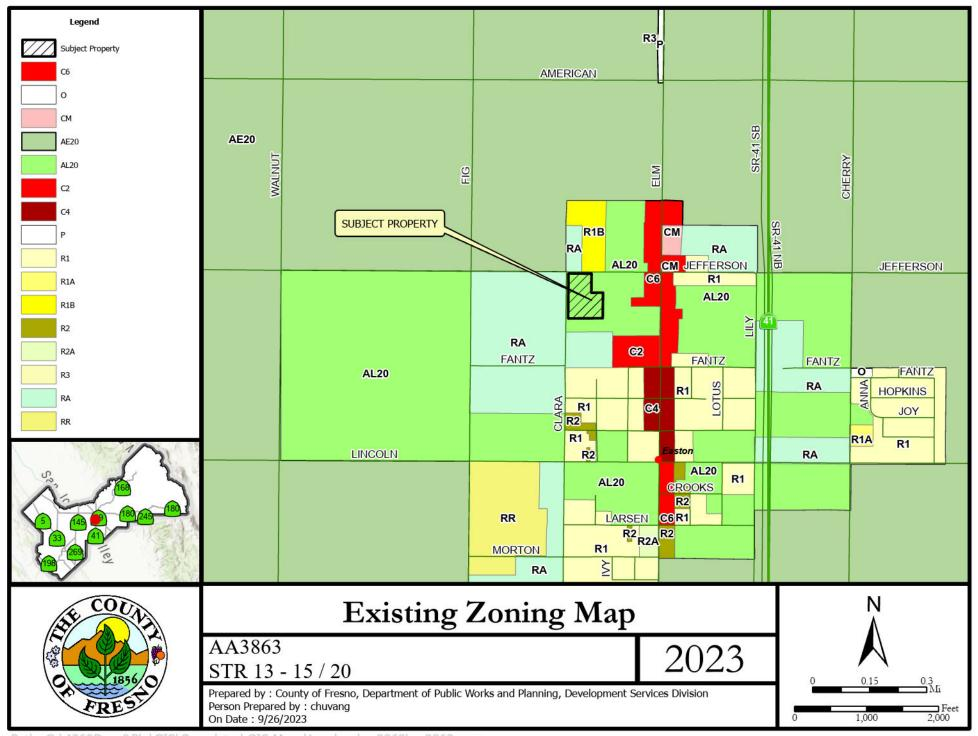
If you do not have comments, please provide a "NO COMMENT" response to our office by the above deadline (e-mail is also acceptable; see email address below).

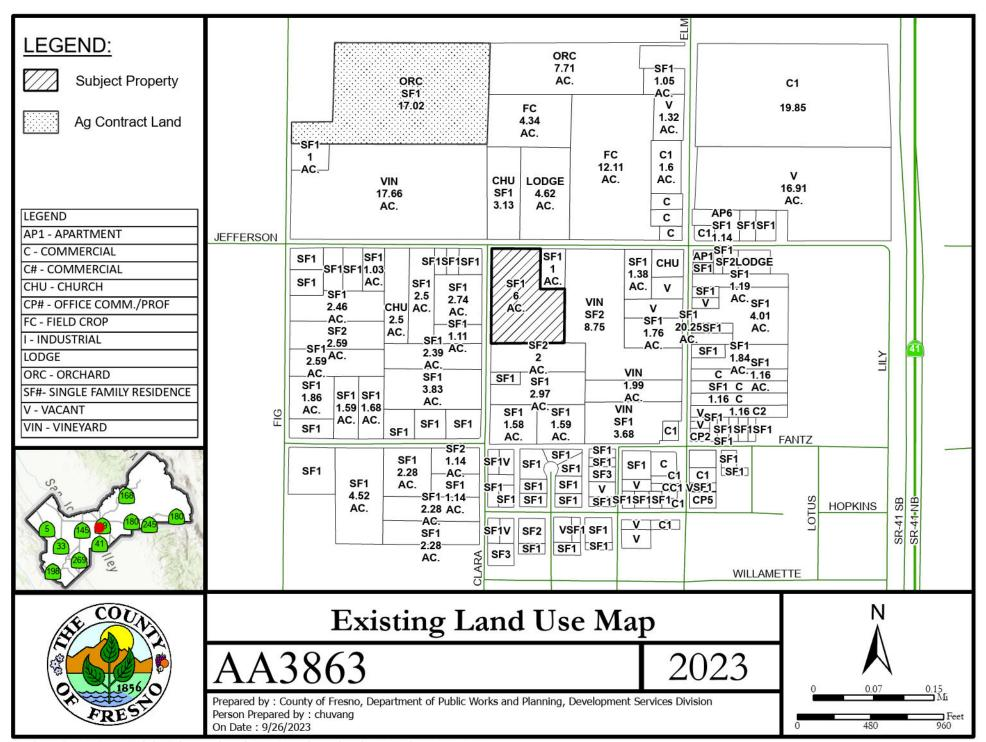
Please address any correspondence or questions related to environmental and/or policy/design issues to me, Alyce Alvarez, Planner, Development Services and Capital Projects Division, Fresno County Department of Public Works and Planning, 2220 Tulare Street, Sixth Floor, Fresno, CA 93721, or call (559) 600-9669, or email alyalvarez@fresnocountyca.gov.

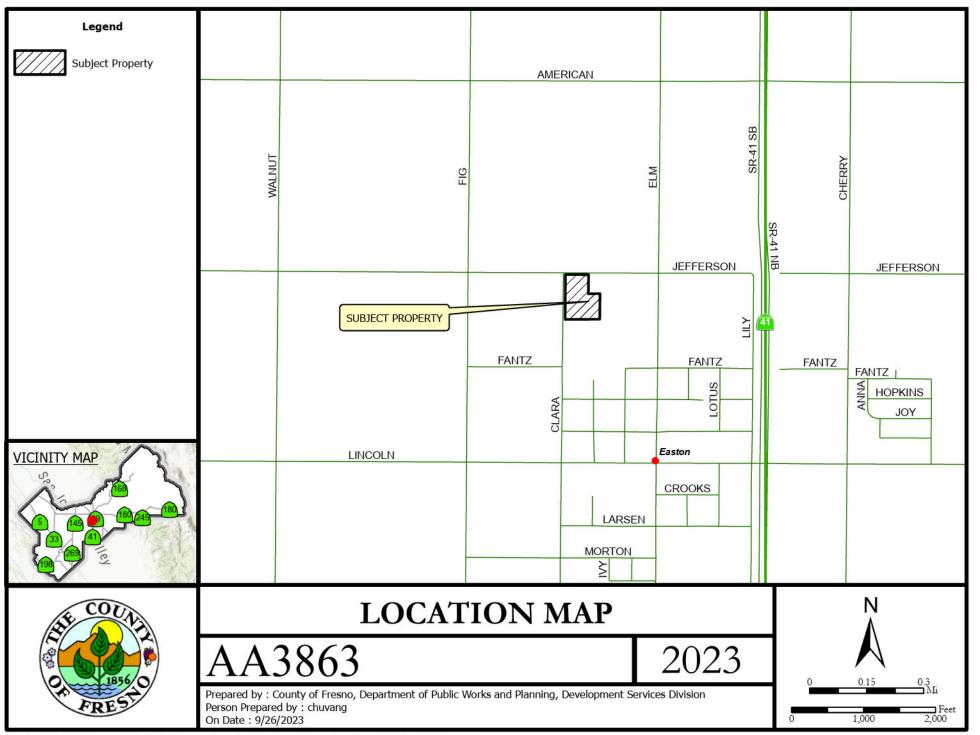
AA G:\4360Devs&PIn\PROJSEC\PROJDOCS\AA\3800-3899\3863\Routing\AA 3863 Routing Ltr.doc

Activity Code (Internal Review): 2369

Enclosures



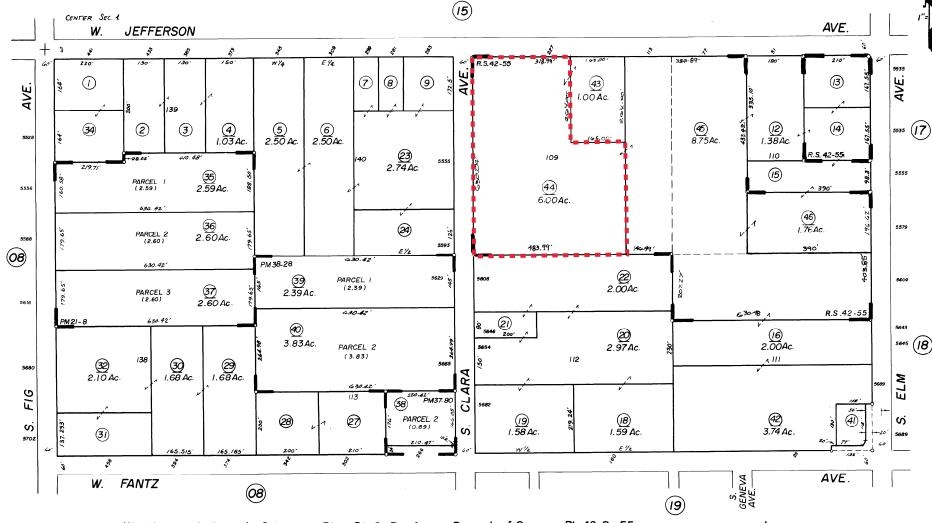




Tax Rate Area

334 - 39

This map is for Assessment purposes only. It is not to be construed as portraying legal ownership or divisions of land for purposes of zoning or subdivision law.



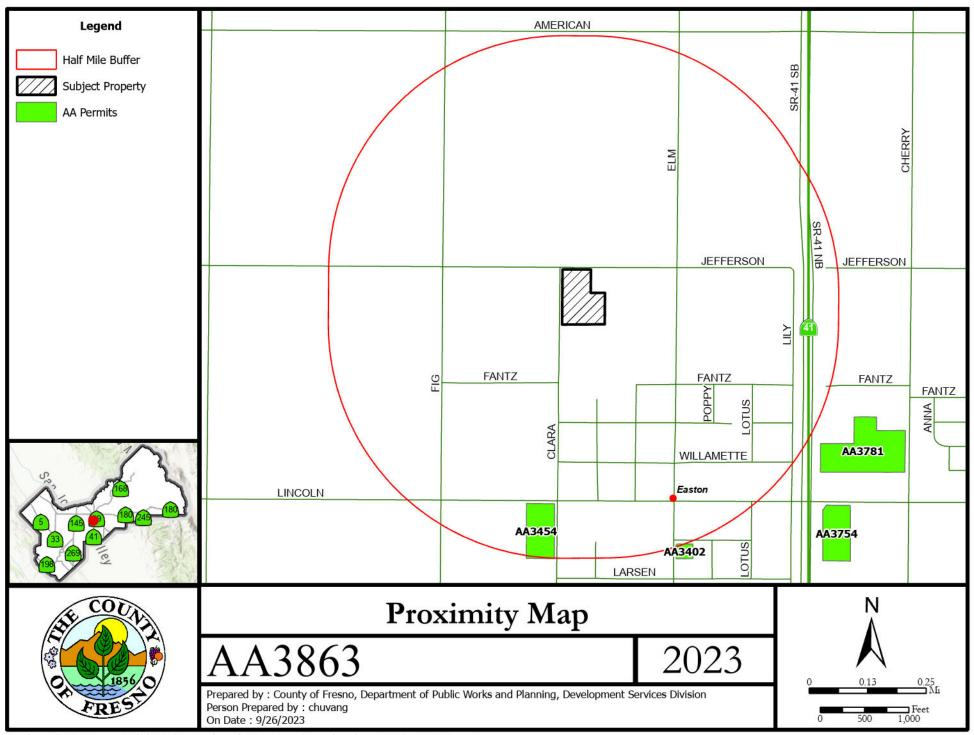
Washington Irrigated Colony - Plat Bk. 2, Pg. 4
Parcel Map No. 3095 - Bk. 21, Pg. 8
Parcel Map No. 5839 - Bk. 37, Pg. 80
Parcel Map No. 6065 - Bk. 38. Pg. 28

Record of Survey- Bk. 42, Pg. 55

NOTE - Assessor's Block Numbers Shown in Ellipses. Assessor's Parcel Numbers Shown in Circles. Assessor's Map Bk. 334-Pg. 39
County of Fresno, Calif.







COUNTY CO
FREST

resno County	Department	of	Public	Works	and	Planning

Date Received:

MAILING ADDRESS:

LOCATION:

					L.	1. debue	ationiton	_
est	corner	of	Tulare	&	"M"	Streets.	Suite	A

1856 O	Department of P Development Se 2220 Tulare St., (Fresno, Ca. 9372	5 th Floor	St Fi	outhwest corn treet Level resno Phone: oll Free:	er of Tulare & "N (559) 600-4497 1-800-742-1011	• • • • • • • • • • • • • • • • • • • •
APPLICATION FOR:	1703110, 04. 5572	.			OF PROPOSED US	
Pre-Application (Type)						
			1 2			6-acre parcel in the AL- num) Zone District to R
Amendment Application			A A	(single family re	esidential agricultura	l) Zone District with the
		for 2 nd Residence	l in	itent of creating	4 equal size lots.	
☐ Conditional Use Permit		Determination of Merger				
☐ Variance (Class)/Mir	or Variance	Agreements				
Site Plan Review/Occup	ancy Permit	ALCC/RLCC				
☐ No Shoot/Dog Leash La	w Boundary	Other				
General Plan Amendme	\$.TX	mendment)				
☐ Time Extension for		onaony	1			
CEQA DOCUMENTATION:	X Initial Study	□ PER □ N/A			***************************************	
PLEASE USE FILL-IN FORM and deeds as specified on LOCATION OF PROPERTY:	OR PRINT IN BLAC	CK INK. Answer all ques	of Deed, incl			orms, statements,
	petween_East Side			n Avenue		
	Warrange and the second		and Ell	II Avenue	Vermental and the second secon	
		7 West Jefferson Ave.				
APN: 334-390-44	Parcel si	ze:6.0 Acres	S	ection(s)-Twp,	/Rg: S_4 T_	15 S/R 20 E
I, the above described proping knowledge. The foregoing			d documents a			
Jeffery Carl Wagner		227 W. Jefferson Ave.	Fresno		93706	(559) 505-8199
Owner (Print or Type)		Address	City		Zip	Phone
Dale G. Mell & Associates		2090 N. Winery Ave.	Fresno		93703	(559) 292-4046
Applicant (Print or Type)		Address	City		Zip	Phone
Same as Representative Representative (Print or Type)	**************************************	Address				
100 N		Address	City		Zip	Phone
CONTACT EMAIL:				1		
OFFICE USE C	NLY (<i>PRINT FOR</i>	M ON GREEN PAPER	?)		UTILITIES AVAILA	ABLE:
Application Type / No.: SF	PR	Fee: S	\$		Are services.	
Application Type / No.:		Fee: S	\$	WATER: \	/es □/ No□	
Application Type / No.:		Fee: S	\$	Agency:		
Application Type / No.:		Fee: S	\$	Agency.		
PER/Initial Study No.:		Fee: S	\$	SEWER:	Yes / No	
Ag Department Review:		Fee: S	\$			
Health Department Reviev	v:	<u>Fee: \$</u>		Agency:		
Received By:	Invoice No.	: TOTAL: \$	\$			
STAFF DETERMINATION	l: This permit is so	ught under Ordinance S	Section:			
				Sect-Twp/Rg	g: T	S /RE
Related Application(s):				APN #		
Zono District:				APN#	_	



County of Fresno

DEPARTMENT OF PUBLIC WORKS AND PLANNING STEVEN E. WHITE, DIRECTOR

INITIAL STUDY APPLICATION

IN	STRUCTIONS	
4	swan all avections completely. As in country form and the same for	OFFICE USE ONLY
	swer all questions completely. An incomplete form may delay processing of rapplication. Use additional paper if necessary and attach any supplemental	IS No
info	ormation to this form. Attach an operational statement if appropriate. This	Project
	lication will be distributed to several agencies and persons to determine the	No(s)
	ential environmental effects of your proposal. Please complete the form in a ble and reproducible manner (i.e., USE BLACK INK OR TYPE).	Application Rec'd.:
<u>GE</u>	NERAL INFORMATION	
1.	Property Owner: DERILYN WEBER & JEFFREY (WASPhone/Fax_	559 - 352 - 7184
	Mailing Address: 227 W. JEFFERSON AVE FRESHO City	A 93706
	Street	State/Zip
2.	Applicant: Same Phone/Fax:	
	Mailing Address:	
	Street	State/Zip
3.	Representative: ALE GINELL & ASSOC. Phone/Fax: 55	59-292 4046
	Mailing Address: 2090 N WINERY AVE FRESHO Street City	C4 93703
	Street / City	State/Zip
4.	Proposed Project: AMENDMENT APPLICATION TO REZON	LE FROM AL-ZE
	TO R-A FOR LAND DIVISION TO GREATE 4 PARCE	LS FROM(E)
	COAC, PARCEL.	
<i>5</i> .	Project Location: SOUTHEAST CORNER W. JEFFERS	and done &
<i>J</i> .	SOUTH CLARS AVENUE NO THE COMMUNIT	SIGHT FROM !
	Project Address: 127 14 Jane 2 1 5 Jan.	4 BF CASION
6.	Project Address: 227 W. JEFFERSON AVE	
<i>7</i> .	Section/Township/Range: 4 / 15 / 20 8. Parcel Size: 6	Ac
9.	Assessor's Parcel No. 334 - 390 -44	OVER

10.	Land Conservation Contract No. (If applicable):
11.	What other agencies will you need to get permits or authorization from:
12.	LAFCo (annexation or extension of services) SJVUAPCD (Air Pollution Control District)
	the National Environmental Policy Act (NEPA) of 1969? Yes _X No If so, please provide a copy of all related grant and/or funding documents, related information and environmental review requirements.
13.	Existing Zone District ¹ : AL-20
14.	Existing General Plan Land Use Designation!: Low DEWSITY RES. RESERVE
<u>EN</u>	VIRONMENTAL INFORMATION
15.	Present land use:
	Any perennial or intermittent water courses? If so, show on map:
	Is property in a flood-prone area? Describe:
16.	Describe surrounding land uses (e.g., commercial, agricultural, residential, school, etc.): North: Commercial CPDES. HALL & PARTING LOT SAINT JUNE CHURCH/AG WIE South: RESIDENTIAL (Low DENTITY SINGLE FAM)
	West: Low DENSITY RESIDENTIAL.
	West: Low (JENSITY RESIDENTIAL.

<i>Wh</i>	at land us	e(s) in the area may impact your project?: Nonte
Tra	insportatio	n:
NO		information below will be used in determining traffic impacts from this project. The data also show the need for a Traffic Impact Study (TIS) for the project.
<i>A</i> .		litional driveways from the proposed project site be necessary to access public roads? Yes No
В.	Daily tro	affic generation:
	I.	Residential - Number of Units Lot Size Single Family Apartments 4 4 4 Apartments
	II.	Commercial - Number of Employees Number of Salesmen Number of Delivery Trucks Total Square Footage of Building
	III.	Describe and quantify other traffic generation activities: COMMENCIAL TRUCK
Desi	cribe any s	cource(s) of noise from your project that may affect the surrounding area: TON NOISE LANGE TRUCKS, SAWS, NANGUMS; MUSIC.
Desc		ource(s) of noise in the area that may affect your project: TORIVE BY VIEHICLE
Desc	cribe the pi	robable source(s) of air pollution from your project: \(\mathcal{E} + \mathcal{H} \) Cl \(\mathcal{E} \) EM f\$\$\left(5)\left(5)\left(5)\right)\$

24.	Anticipated volume of water to be used (gallons per day)2: BOGAL PER LEYESON /= 160 Gay/DAY
25.	Proposed method of liquid waste disposal: (×) septic system/individual () community system³-name
26.	Estimated volume of liquid waste (gallons per day)2: 120 GAL/DAY.
27.	Anticipated type(s) of liquid waste: WASHING - SEPTIC -
28.	Anticipated type(s) of hazardous wastes ² :None
29.	Anticipated volume of hazardous wastes ² :
30.	Proposed method of hazardous waste disposal ² : N/A
	Anticipated type(s) of solid waste: RESIDENTIAL FOOT CONTAINERS . PAPER-
<i>32</i> .	Anticipated amount of solid waste (tons or cubic yards per day): 4.5 LBS/PERSON . 2 0.0045 TONS/
	Anticipated amount of waste that will be recycled (tons or cubic yards per day): 25% -50% RECYCLES
34.	Proposed method of solid waste disposal: PRIVATE CARRIER
35.	Fire protection district(s) serving this area:
36.	Has a previous application been processed on this site? If so, list title and date:
<i>37</i> .	Do you have any underground storage tanks (except septic tanks)? Yes No
38.	If yes, are they currently in use? Yes No
	THE BEST OF MY KNOWLEDGE, THE FOREGOING INFORMATION IS TRUE. 1.24.2013 DATE

(Revised 12/14/18)

¹Refer to Development Services and Capital Projects Conference Checklist ²For assistance, contact Environmental Health System, (559) 600-3357 ³For County Service Areas or Waterworks Districts, contact the Resources Division, (559) 600-4259

NOTICE AND ACKNOWLEDGMENT

INDEMNIFICATION AND DEFENSE

The Board of Supervisors has adopted a policy that applicants should be made aware that they may be responsible for participating in the defense of the County in the event a lawsuit is filed resulting from the County's action on your project. You may be required to enter into an agreement to indemnify and defend the County if it appears likely that litigation could result from the County's action. The agreement would require that you deposit an appropriate security upon notice that a lawsuit has been filed. In the event that you fail to comply with the provisions of the agreement, the County may rescind its approval of the project.

STATE FISH AND WILDLIFE FEE

State law requires that specified fees (effective January 1, 2023: \$3,839.25 for an EIR; \$2,764.00 for a Mitigated/Negative Declaration) be paid to the California Department of Fish and Wildlife (CDFW) for projects which must be reviewed for potential adverse effect on wildlife resources. The County is required to collect the fees on behalf of CDFW. A \$50.00 handling fee will also be charged, as provided for in the legislation, to defray a portion of the County's costs for collecting the fees.

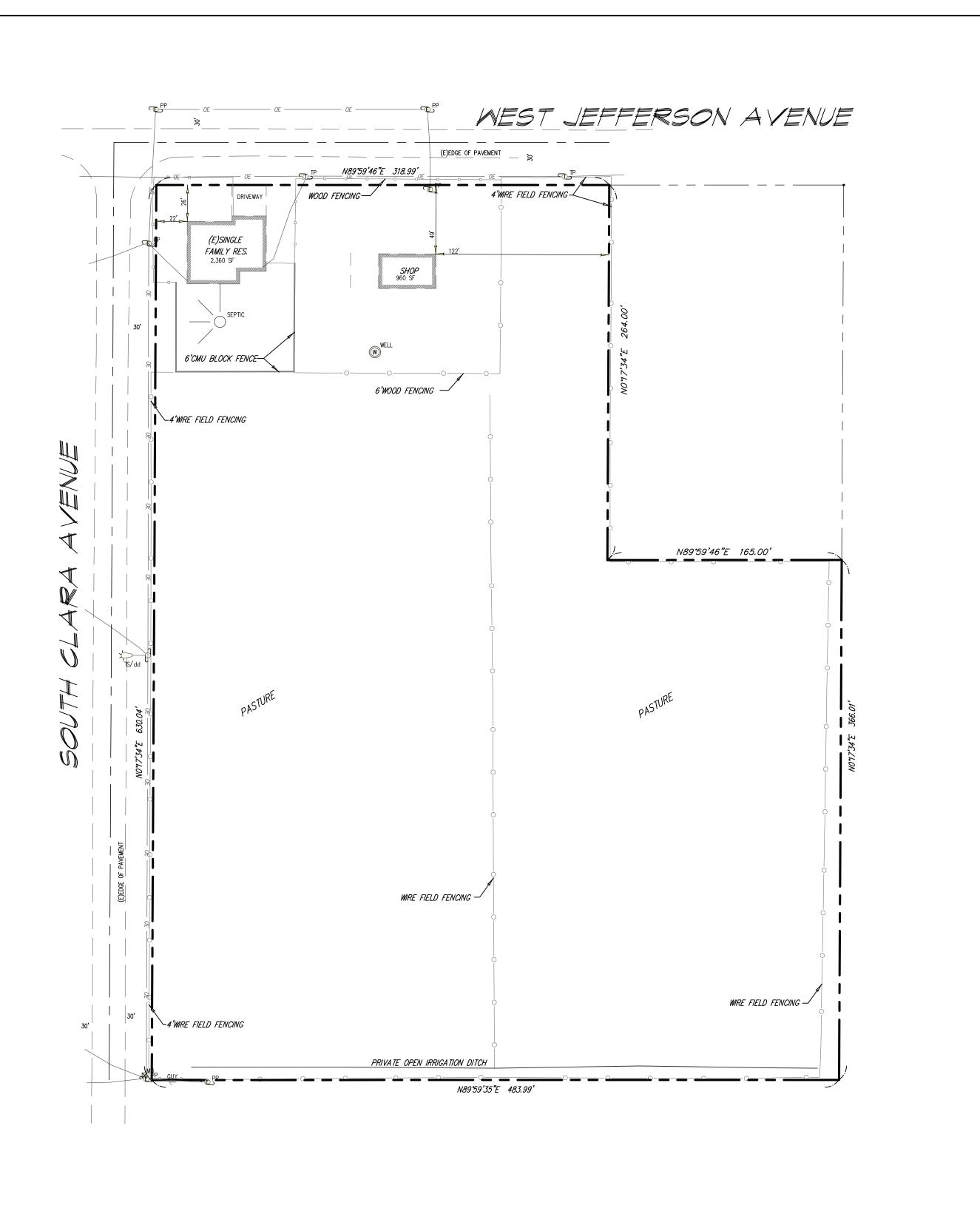
The following projects are exempt from the fees:

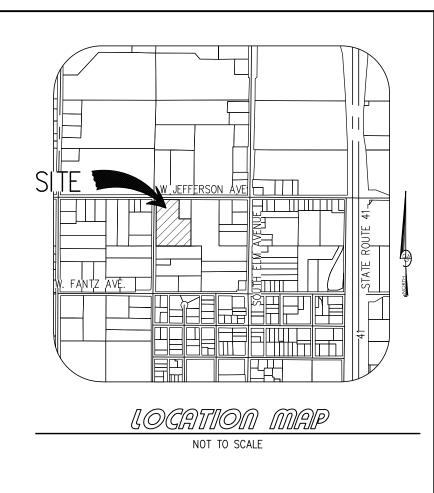
- 1. All projects statutorily exempt from the provisions of CEQA (California Environmental Quality Act).
- 2. All projects categorically exempt by regulations of the Secretary of Resources (State of California) from the requirement to prepare environmental documents.

A fee exemption may be issued by CDFW for eligible projects determined by that agency to have "no effect on wildlife." That determination must be provided in advance from CDFW to the County at the request of the applicant. You may wish to call the local office of CDFW at (559) 222-3761 if you need more information.

Upon completion of the Initial Study you will be notified of the applicable fee. Payment of the fee will be required before your project will be forwarded to the project analyst for scheduling of any required hearings and final processing. The fee will be refunded if the project should be denied by the County.

G:\\4360Devs&Pln\PROJSEC\PROJDOCS\TEMPLATES\IS-CEQA TEMPLATES\Initial Study App.dotx






AMENDMENT APPLICATION SITE PL

PREPARED FOR: JEFFREY WAGNER

G. MELL
OCIATES
YING SERVICES
VO, CALIFORNIA 93703

DALE G. I

RASSOCI
ENGINEERING & SURVEYING
090 NORTH WINERY AVENUE, FRESNO, CA
5:59) 292-4046 * FAX 251-9220 * EMAIL: DMASUBMINTA



JOB # 23-025

DRAWN BY: E. GARCIA

CHECKED BY: DGM

SCALE: 1' = 50'

DATE: 06/15/23

DWG # 23-025TPM

FIELD BOOK: 462-5

DATE OF SURVEY: 05/23-23

LAST REVISED: .07/25/23

SHFFT 1 OF 1

SCALE: 1" = 50 '

GRAPHIC SCALE

I INCH = 50 FEET

3

国前 W'5 P345 Wif. H375 "5:hb*'5は 15 EM3 #43 H3 (15 EM) | 2022-0140559

FRESNO County Recorder Paul Dictos, CPA

Friday, Nov 18, 2022 09:02:38 AM

Titles: 1

Pages: 3

Fees: CA SB2 Fee: Taxes:

RANDOLF KRBECHEK ESQ

\$25.00 \$0.00 \$0.00

WHEN RECORDED MAIL TO

RECORDING REQUESTED BY

Randolf Krbechek, Esq.

NAME

Randolf Krbechek, Esq.

ADDRESS

9477 N. Fort Washington Road, Suite 104

CITY

Fresno, CA 93730

MAIL TAX STATEMENTS TO

NAME

Jeffrey C. Wagner and Derilyn J. Weber, Trustees

ADDRESS

227 W. Jefferson Avenue

CITY

Fresno, CA 93706

TRUST TRANSFER DEED

APN NO. 334-390-44

THE UNDERSIGNED GRANTOR(s) DECLARE(s) DOCUMENTARY TRANSFER TAX is \$0.00 (Rev. & Tax. Code § 11930 – Transfer into or out of a trust)

THIS DOCUMENT IS EXEMPT FROM THE \$75 FEE PER CAL. GOVERNMENT CODE SECTION 27388.1 because it is a transfer of real property that is a residential dwelling to an owner-occupier

FOR A VALUABLE CONSIDERATION, receipt of which is hereby acknowledged, **DERILYN WEBER** and **JEFFREY CARL WAGNER**, wife and husband as joint tenants, hereby **GRANT** to **DERILYN JEAN WEBER** and **JEFFREY CARL WAGNER**, Trustees of The Wagner-Weber Trust, all of their right, title, and interest in and to the following described real property in the unincorporated area of the County of Fresno, State of California:

SEE EXHIBIT A ATTACHED HERETO AND INCORPORATED HEREIN BY THIS REFERENCE

Dated: November 3, 2022.

DERILYN WEBER

1

JEFI

EXHIBIT A

The following described property in the unincorporated area of the County of Fresno, State of California:

That portion of the Southeast Quarter of Section 4, Township 15 South, Range 20 East, Mount Diablo Base and Meridian, County of Fresno, State of California, being more particularly described as follows:

The West 7 acres of Lot 109 of Washington Irrigated Colony, according to the "Map of the Washington Irrigated Colony" filed in the office of the County Recorder of Fresno County, California, March 13, 1878, and transcribed in Volume 2, Page 2 of Plats, in the office of the County Recorder of said County.

Except therefrom the East 165 feet of the North 264 feet thereof.

Commonly known as 227 W. Jefferson Avenue, Fresno, CA 93706 Fresno County Assessor's Parcel No. 334-390-44

ACKNOWLEDGMENT

A notary public or other officer completing this certificate verifies only the identity of the individual who signed the document to which this certificate is attached, and not the truthfulness, accuracy, or validity of that document.

STATE OF CALIFORNIA) ss. COUNTY OF FRESNO)

On November 3, 2022, before me, Randolf Krbechek, a Notary Public, personally appeared **DERILYN WEBER** and **JEFFREY CARL WAGNER**, who proved to me on the basis of satisfactory evidence, to be the persons whose names are subscribed to the within instrument and acknowledged to me that they executed the same in their authorized capacity, and that by their signatures on the instrument the persons or the entities upon behalf of which the persons acted executed the instrument.

I certify under Penalty of Perjury under the laws of the State of California that the foregoing paragraph is true and correct.

Witness my hand and official seal.

(Signature of Notary Public)